

Option to Call In

If you are experiencing audio problems, join the virtual meeting by phone:

Phone number: 1 864-558-7311

Access Code: 967 858 473#



Exits the meeting. (If you accidentally exit the meeting, you can rejoin.)



dhec South Carolina Department of Health and Environmental Control





scdhec.gov/COVID19

Santee-Lynches Proposed Capacity Use Area Designation **PUBLIC MEETING**



All lines will be muted to avoid echo or feedback



Opportunity for comments following presentation



Meeting will be recorded to share as a resource

How to Participate



Click the Hand Raise icon to be called on to speak



Questions may be typed into the chat & will be addressed as time allows



Unmute with the microphone icon or by dialing *6 on your phone when called on to speak



Hand Raise (click this icon to indicate you would like to speak)



Chat (type to share a question)



Unmute (click the microphone icon to unmute when called upon)





South Carolina Department of Health and Environmental Control

Proposed Santee-Lynches Capacity Use Area

Chesterfield, Clarendon, Kershaw, Lee, Richland, and Sumter Counties

Agenda

- Capacity Use Program Overview Alex Butler, Manager
- Santee-Lynches Area Background
 Lance Foxworth, Hydrogeologist
- Current and Historic Water Use
 Ashley Carothers, Hydrogeologist
- Current Groundwater Conditions
 Andrea Hughes PhD, Hydrogeologist
- Summary and Next Steps
 Alex Butler, Manager
- Questions



South Carolina Department of Health and Environmental Control

Capacity Use Program Overview

PLANNING



- ASSESSMENT -- RESOURCE MANAGEMENT-- DEMAND FORECASTING -

Informed

REGULATION



- GROUNDWATER AND SURFACE WATER **PERMITTING-**
- DESIGNATION AND MANAGEMENT OF **CAPACITY USE AREAS-**
- STAKEHOLDER EDUCATION, TRAINING AND ENGAGEMENT-

SCIENCE



- RESEARCH -







- MODELING -
- TOOL DEVELOPMENT -
- PUBLIC ENGAGEMENT -
- TRAINING AND EDUCATION -

Assumption: The responsible management of South Carolina's water resources is beyond the scope of any single agency or organization and requires cooperation and shared responsibility amongst all agencies and water users



















CDM Smith

PLANNING



- ASSESSMENT -- RESOURCE MANAGEMENT-- DEMAND FORECASTING -



Informed

GreenvilleWater

REGULATION



- GROUNDWATER AND SURFACE WATER **PERMITTING** -
- DESIGNATION AND MANAGEMENT OF **CAPACITY USE AREAS-**
- STAKEHOLDER EDUCATION, TRAINING AND ENGAGEMENT-

CONGAREE RIVERKEEPER®













- MODELING -
- TOOL DEVELOPMENT -
- TRAINING AND EDUCATION -





- RESEARCH -
- PUBLIC ENGAGEMENT -

















US Army Corps of Engineers





Water Quantity Programs

Groundwater Use and Reporting

- Since the 1970s
- Issue permits in designated capacity areas of the coastal plain over for use over 3
 million gallons in any month (~1in of water per week for 28 acres or average use for 1000 people)
- Users outside of Capacity Use Areas must register wells if well or well system will use over 3 million gallons in any month
- All registered and permitted groundwater withdrawers report their annual water use to the Department

Surface Water Withdrawal, Permitting and Reporting

- Since June 2012
- Issue permits / registrations statewide if over 3 million gallons in any month
- All registered and permitted surface water withdrawers report their annual water use to the Department

Groundwater Use and Reporting Act Legislative Declaration of Policy

"The General Assembly declares that the general welfare and public interest require that the groundwater resources of the State **be put to beneficial use to the fullest extent to which they are capable**, subject to reasonable regulation, in order to conserve and protect these resources, prevent waste, and to provide and maintain conditions which are conducive to the development and use of water resources."

Prevent Waste

Conserve and Protect

Wedhec

CAPACITY USE PROGRAM

Maintain for Development And Use

Groundwater Use and Reporting Act Capacity Use Area Designation

Where groundwater withdrawal:

- Presents potential adverse effects to the natural resources
- Poses a threat to public health, safety, or economic welfare
- Poses a significant threat to the long-term integrity of the groundwater source

The Department, local government or groundwater withdrawers may initiate a Capacity Use Area designation process

Groundwater Permitting

Groundwater withdrawal permits are required to withdraw and use groundwater equal to or greater than three million gallons in any month in a Capacity Use Area.

Groundwater use categories that are typically permitted:

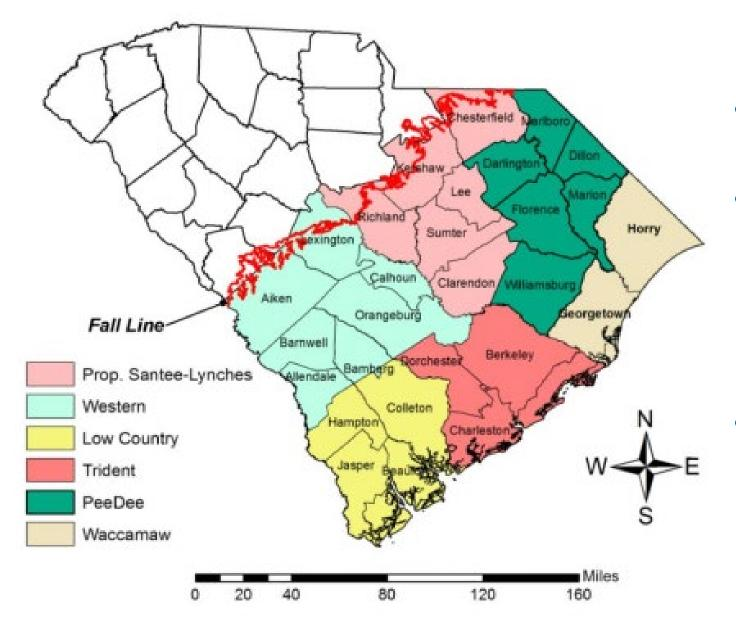
- Public Water Supply
- Industry
- Irrigation

- Golf Course
- Mining
- Thermo Power



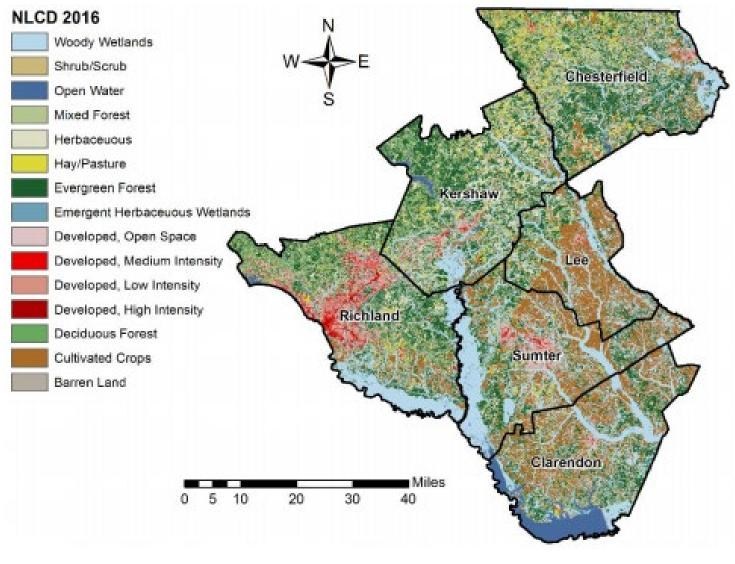
South Carolina Department of Health and Environmental Control

Santee-Lynches Area Background



- 6th Capacity Use Area
- Entire Coastal Plain
 Recommended for
 Groundwater Management
 Program in 2004
- 6 County Area: Chesterfield, Clarendon, Kershaw, Lee, Sumter, and Richland Counties

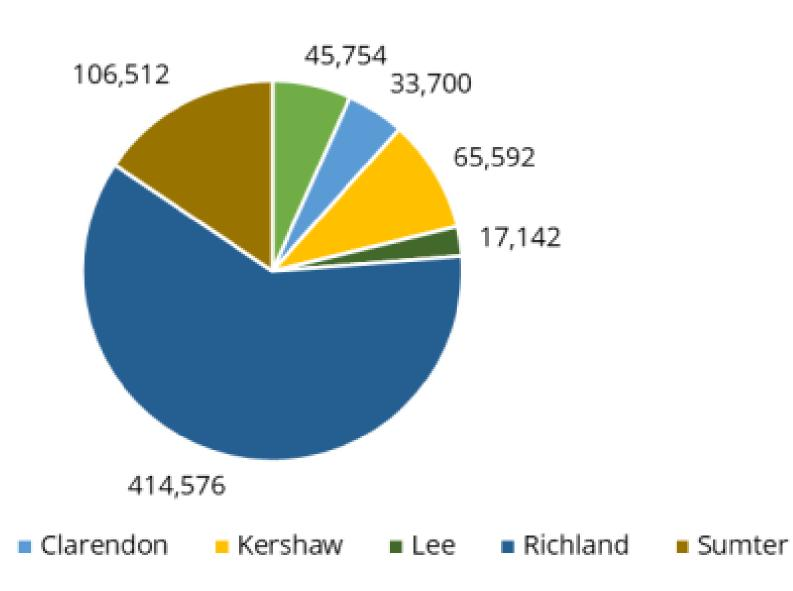
Location, Topography, Land Use



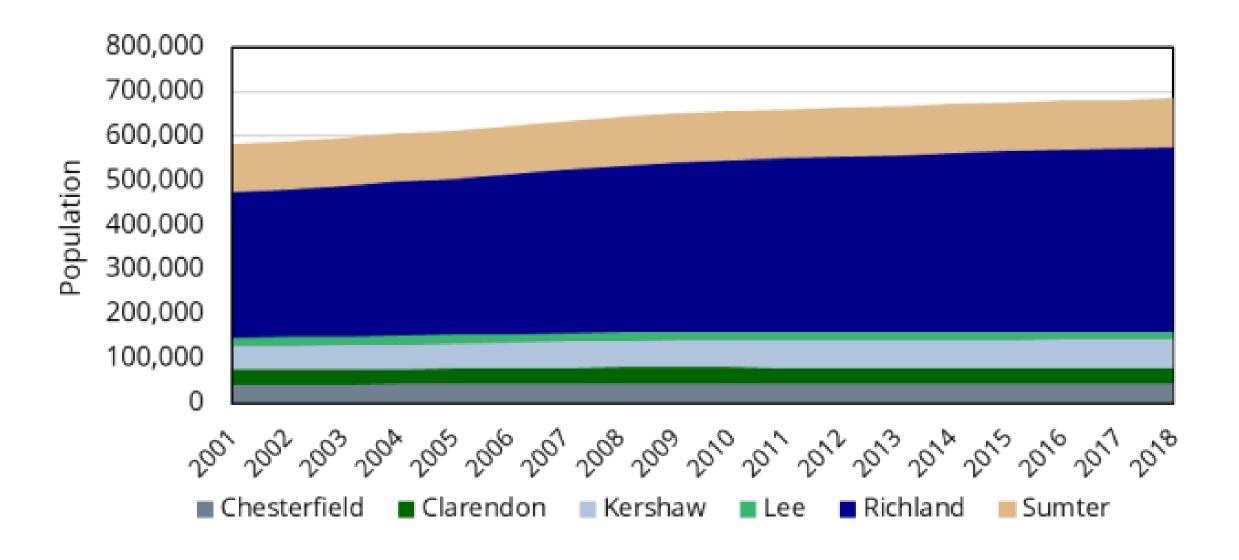
- North East Central part of SC
- 25 feet to 720 feet above mean sea level
- Bounded by Fall Line to North-West and Congaree/Santee
 System to South-West
- Upper Coastal Plain, Sandhills, Lower Coastal Plain to South-East

Population

Chesterfield



Population



Geopolitical Structure Council of Government (COG)

 PDCOG is currently governed by a 27member Board of Directors from six participating counties and serves 33 incorporated municipalities (8 in Chesterfield County).

 SLCOG is currently governed by a 29member Board of Directors from four participating counties and serves 12 incorporated municipalities.

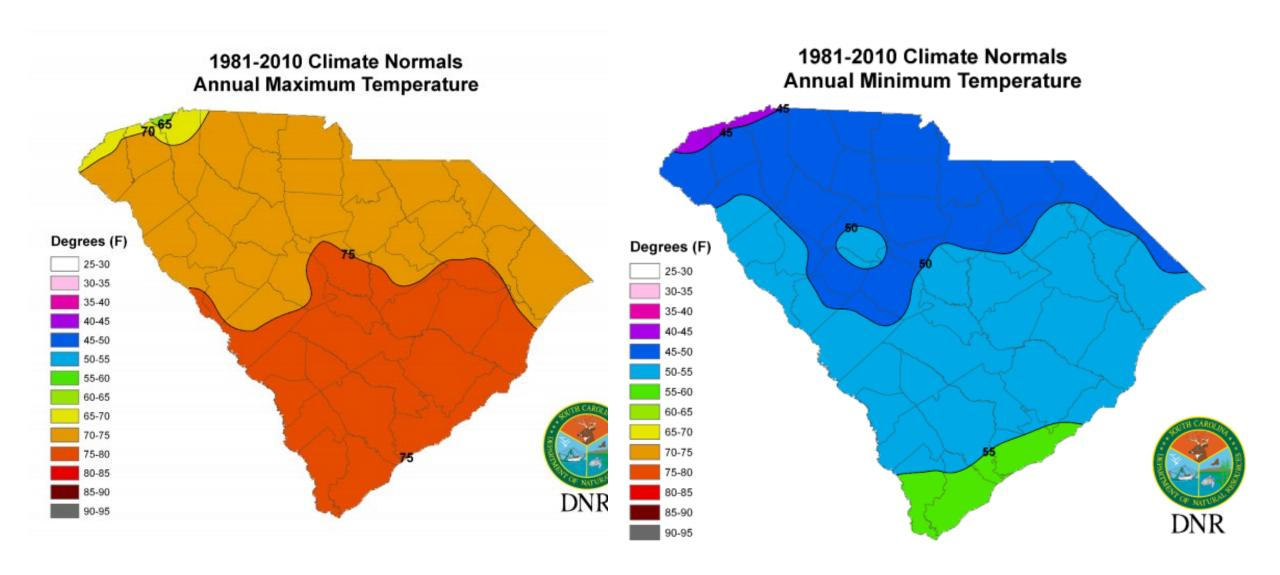
 CMCOG is currently governed by a 51member Board of Directors from four participating counties and serves 30 incorporated municipalities including the state capital of Columbia, South Carolina.



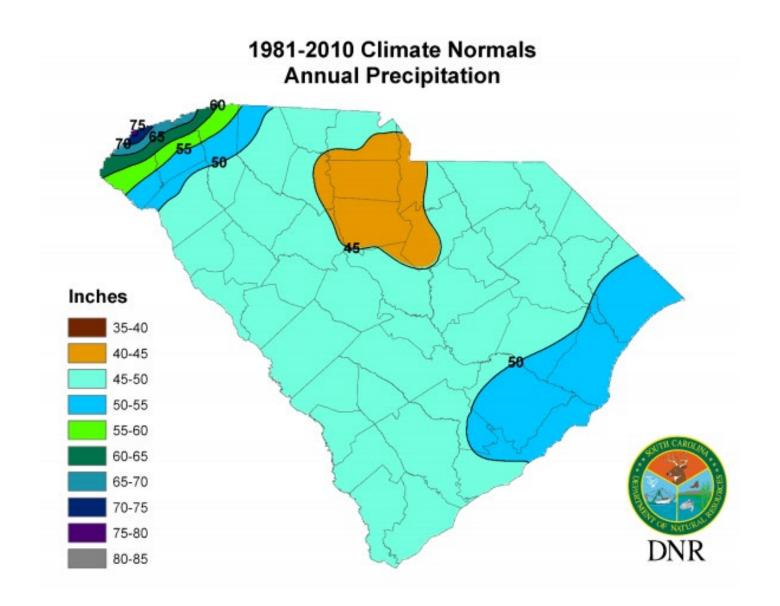
Geopolitical Structure Continued

- Chesterfield, Clarendon, Lee and Sumter counties are governed by a Council/Administrator form of government.
- Kershaw and Richland counties are governed by a Council form of government.
- Cities, towns, and municipalities in the proposed Santee-Lynches CUA implement various forms of government, including Mayor/Council, Council/Manager, or Council only.

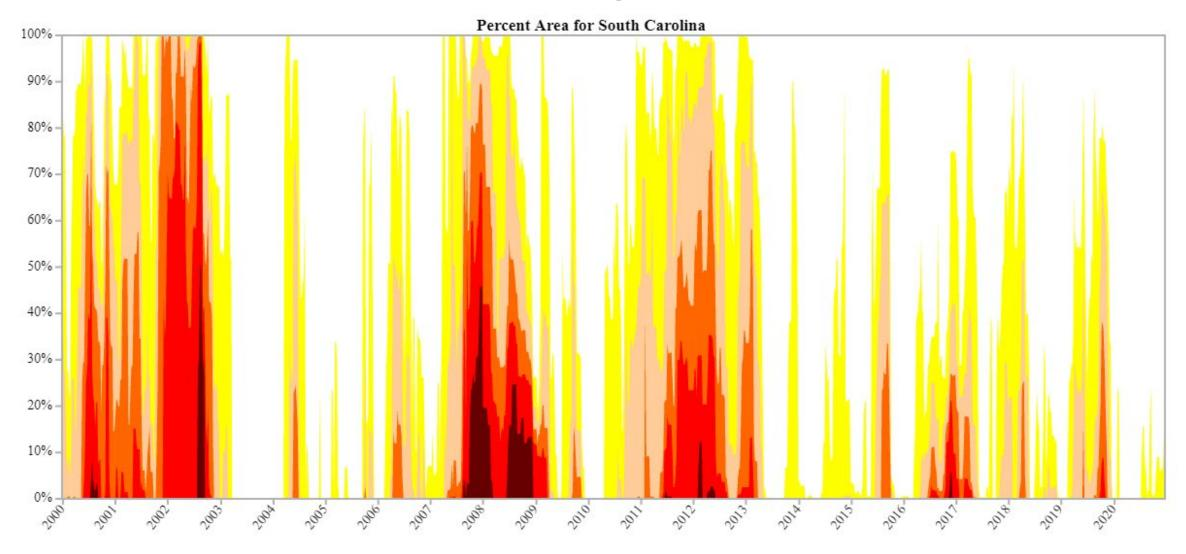
Climate



Climate

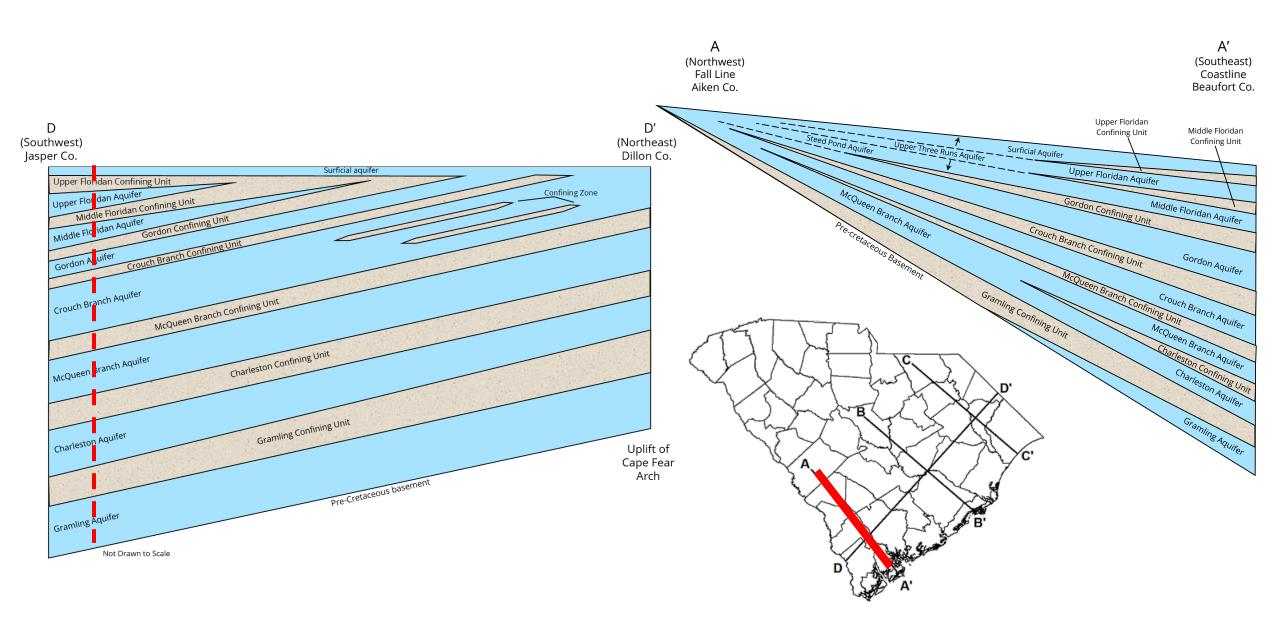


Drought

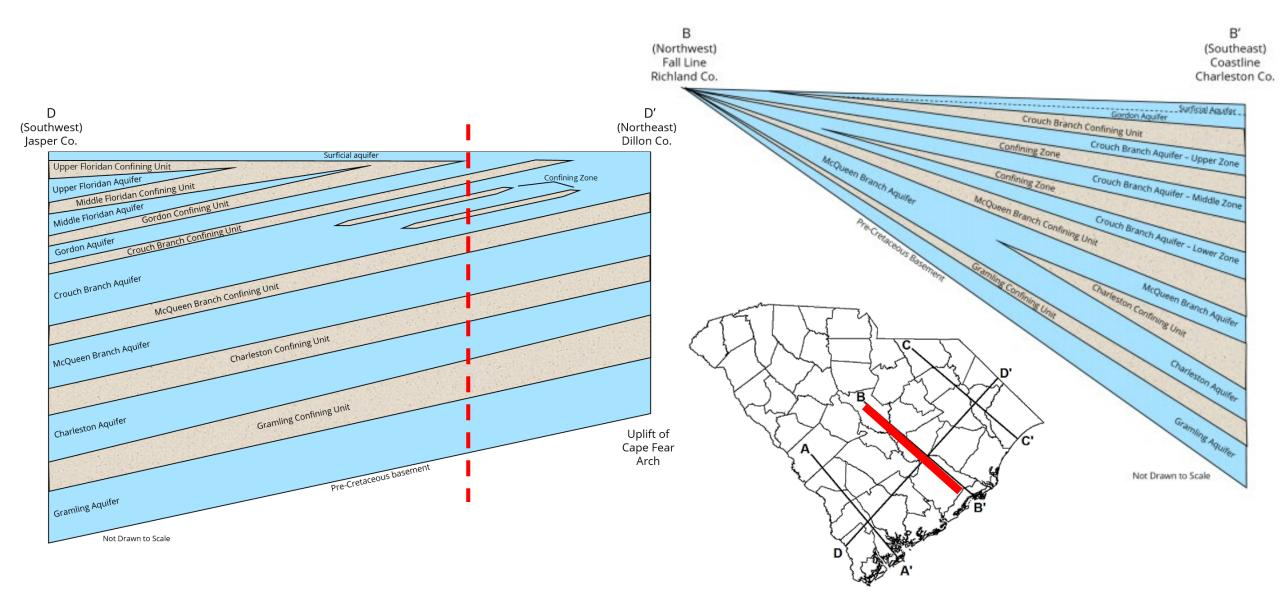


□D1 □D2 □D3 □D4

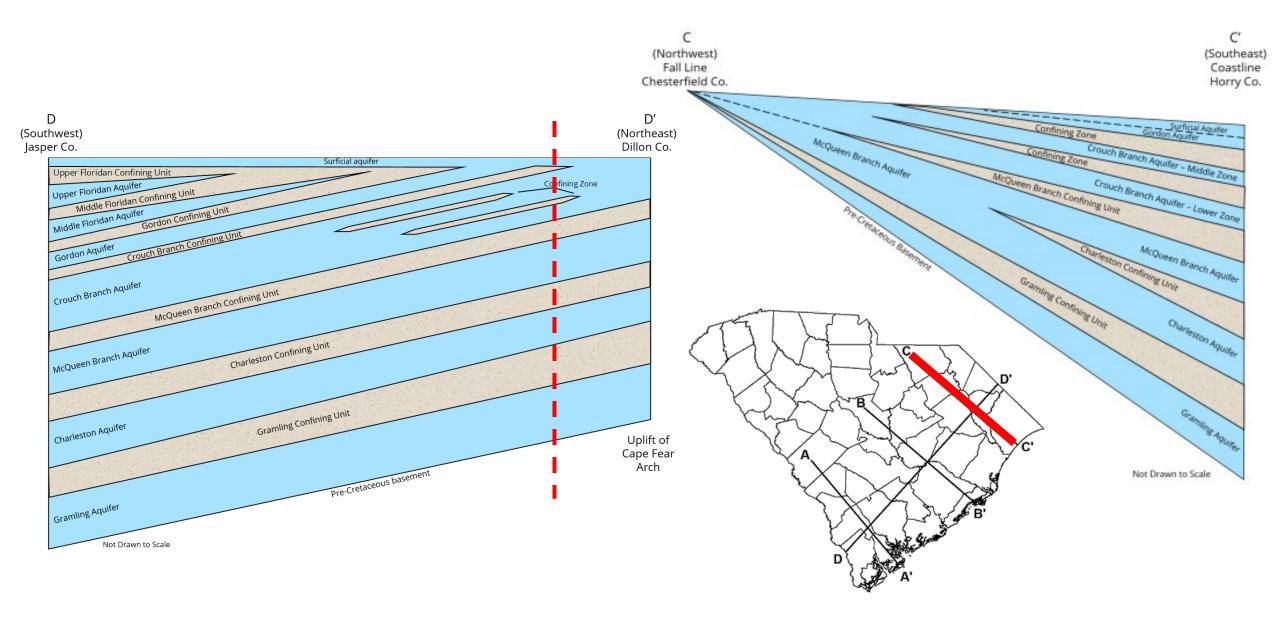
Hydrogeologic Setting



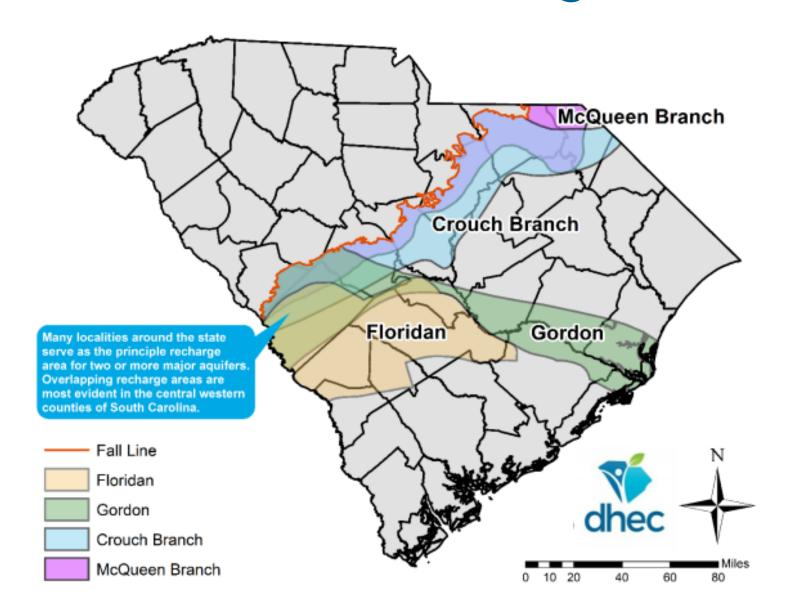
Hydrogeologic Setting



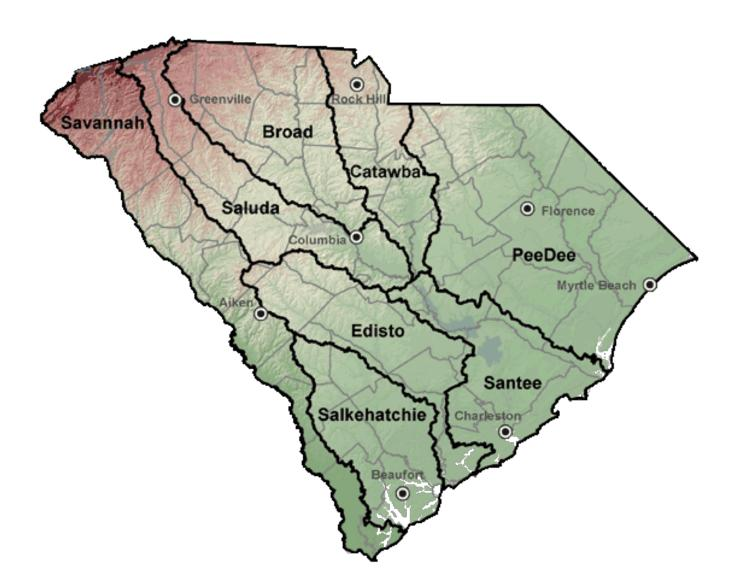
Hydrogeologic Setting



Groundwater Recharge Areas

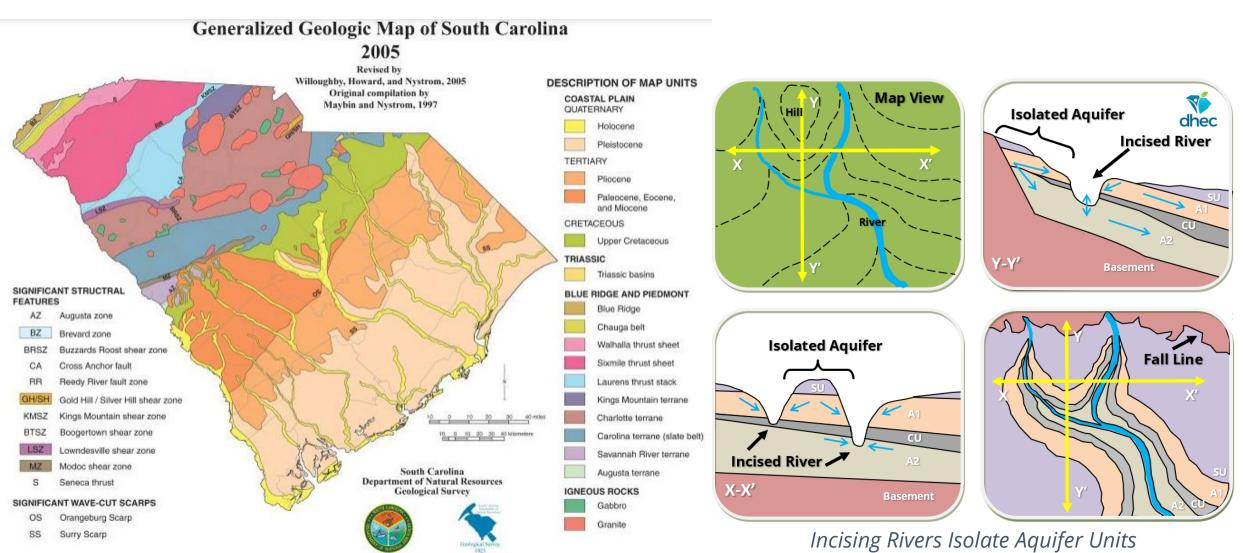


Surface Water



SC Major River Basins

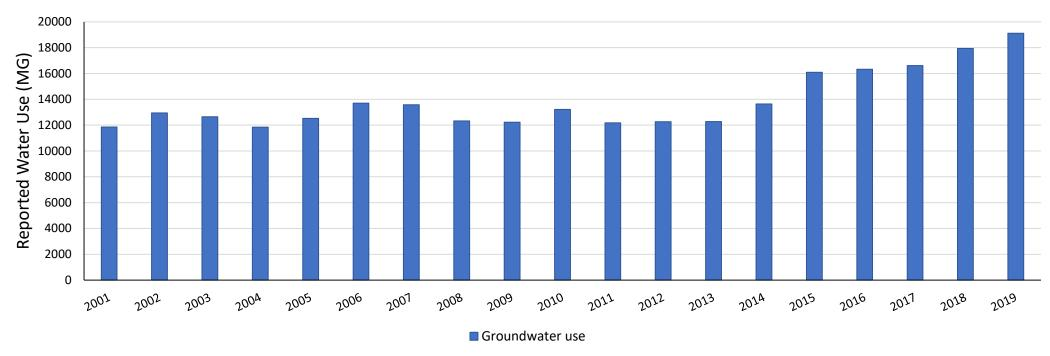
Groundwater Surface Water Interactions

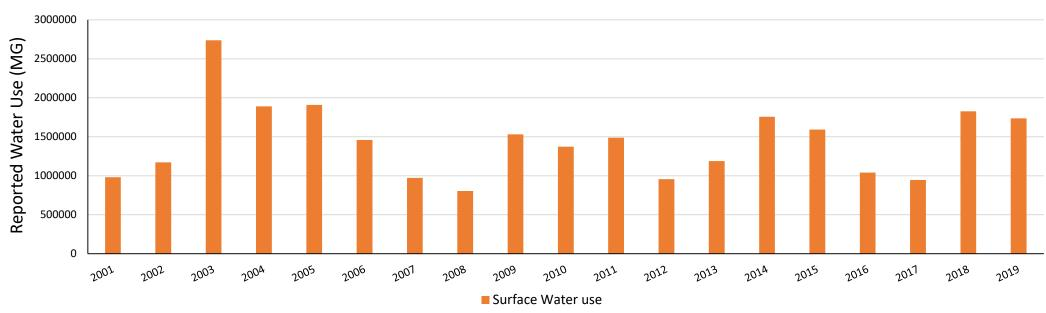


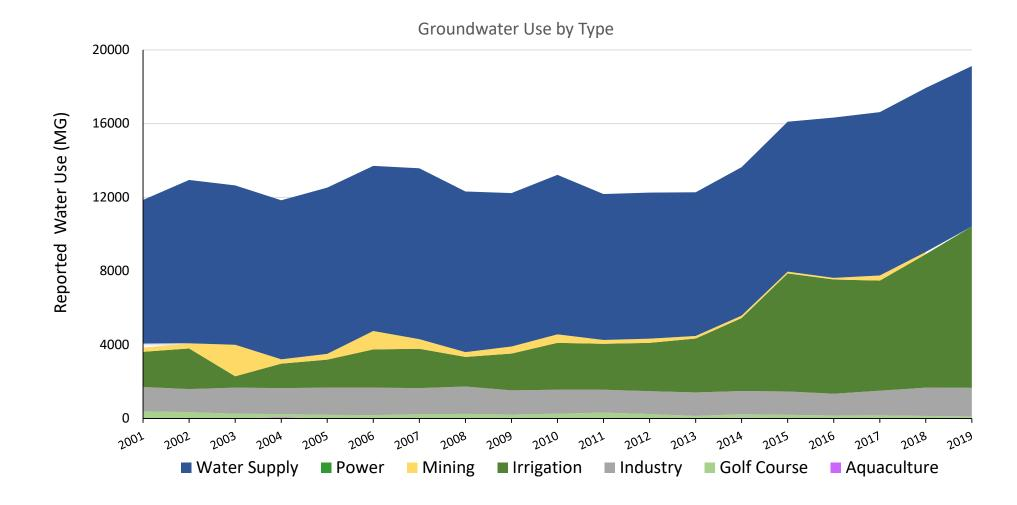


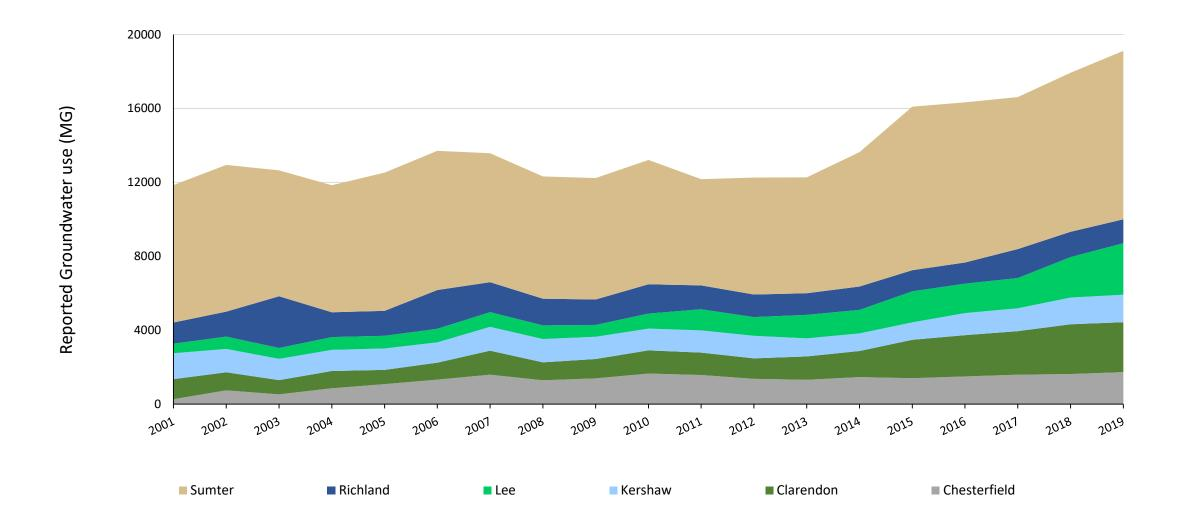
South Carolina Department of Health and Environmental Control

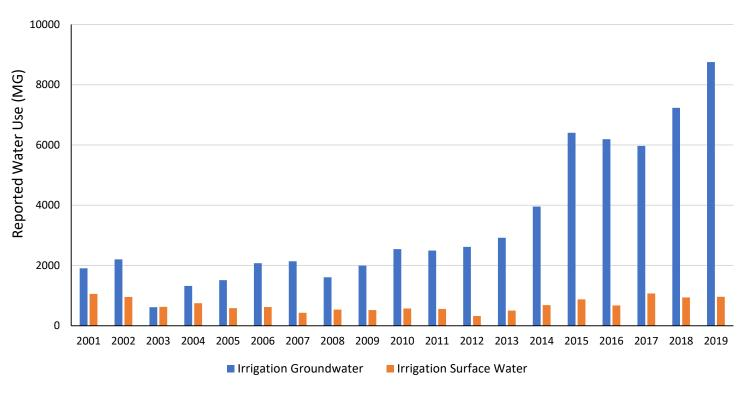
Current and Historic Water Use

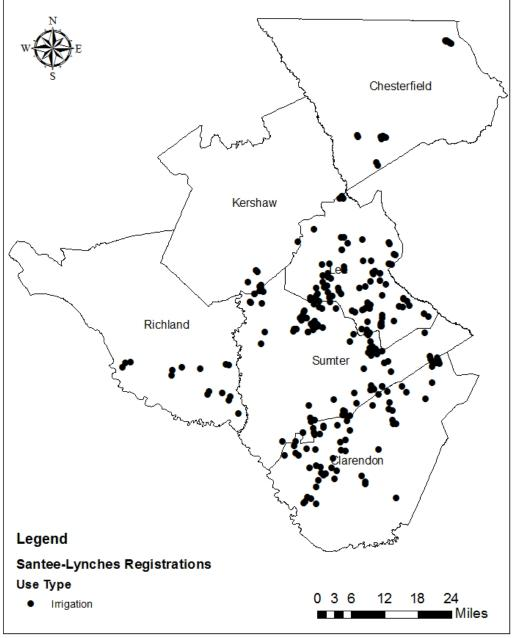


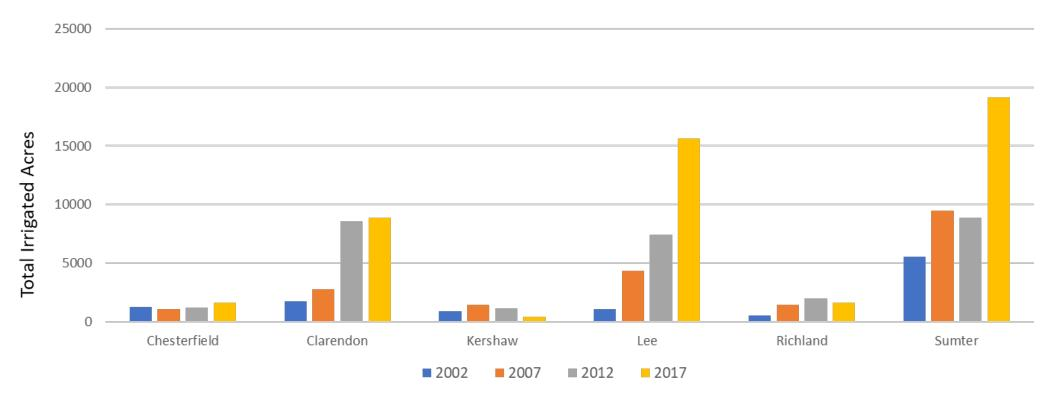




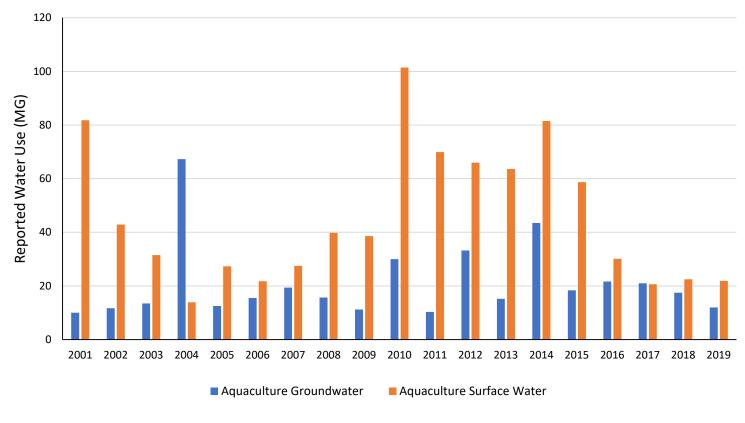


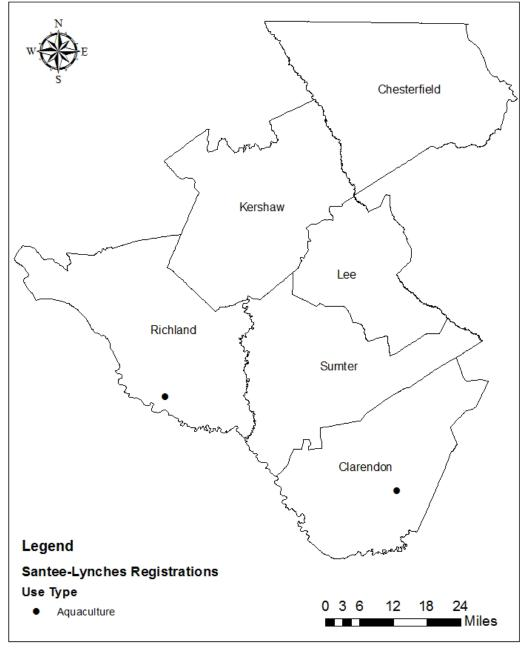


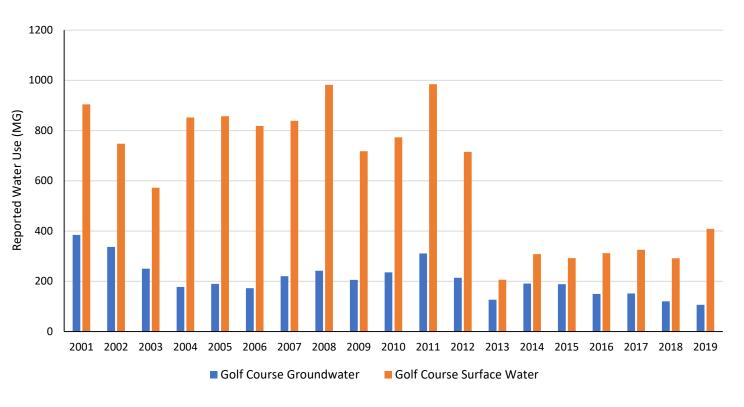


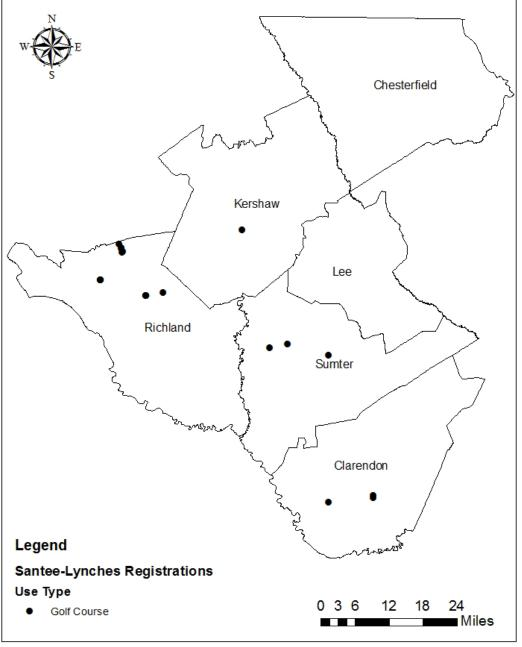


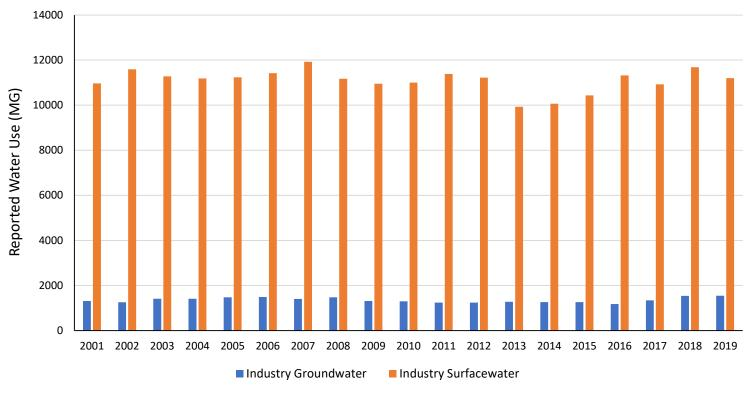
National Agricultural Statistics Service (USDA)

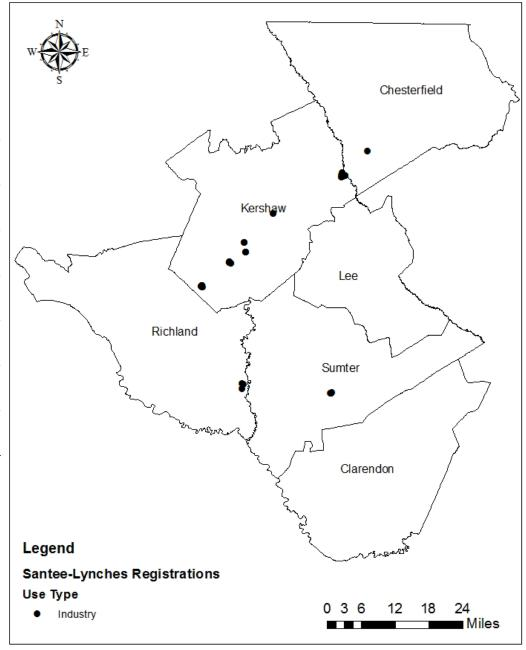


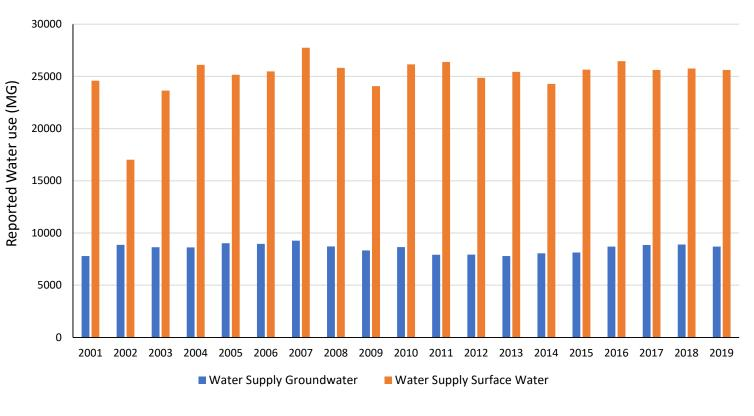


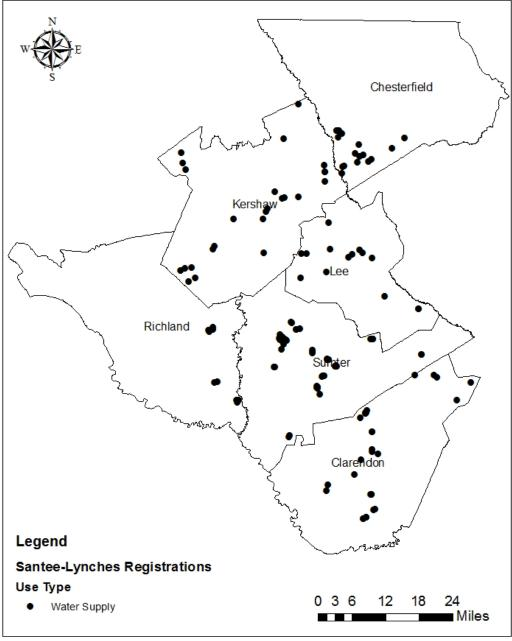


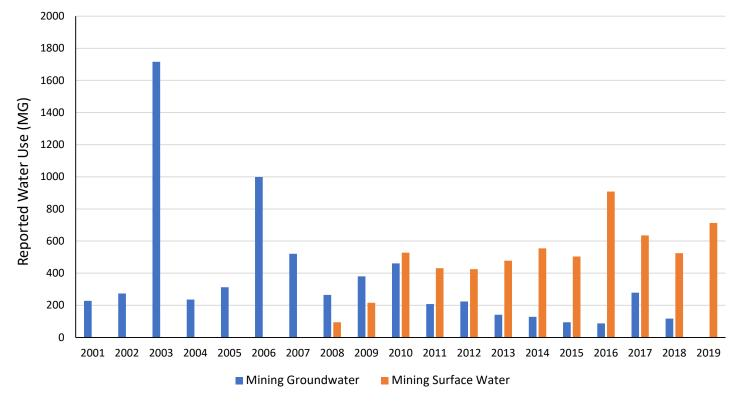


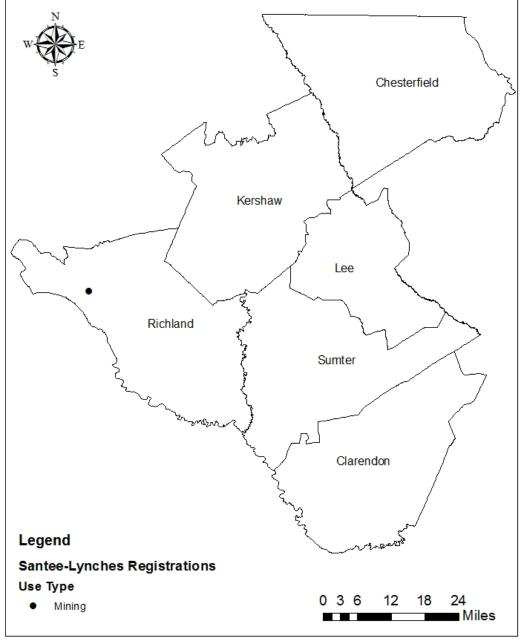






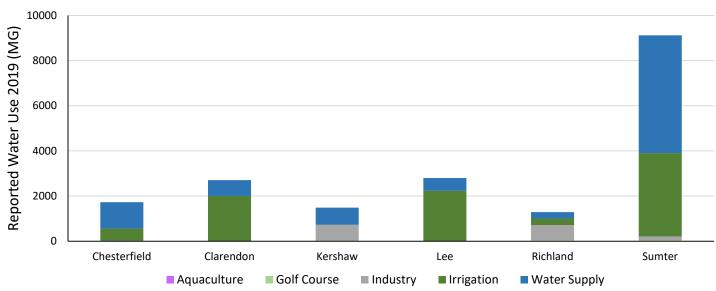


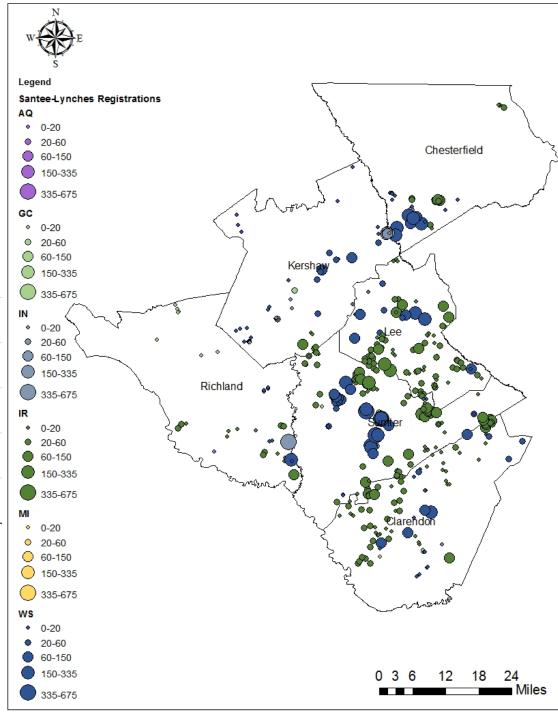




There are currently 510 registered Groundwater wells reporting water use in the Santee-Lynches proposed area.

2019 Groundwater Type Use by County





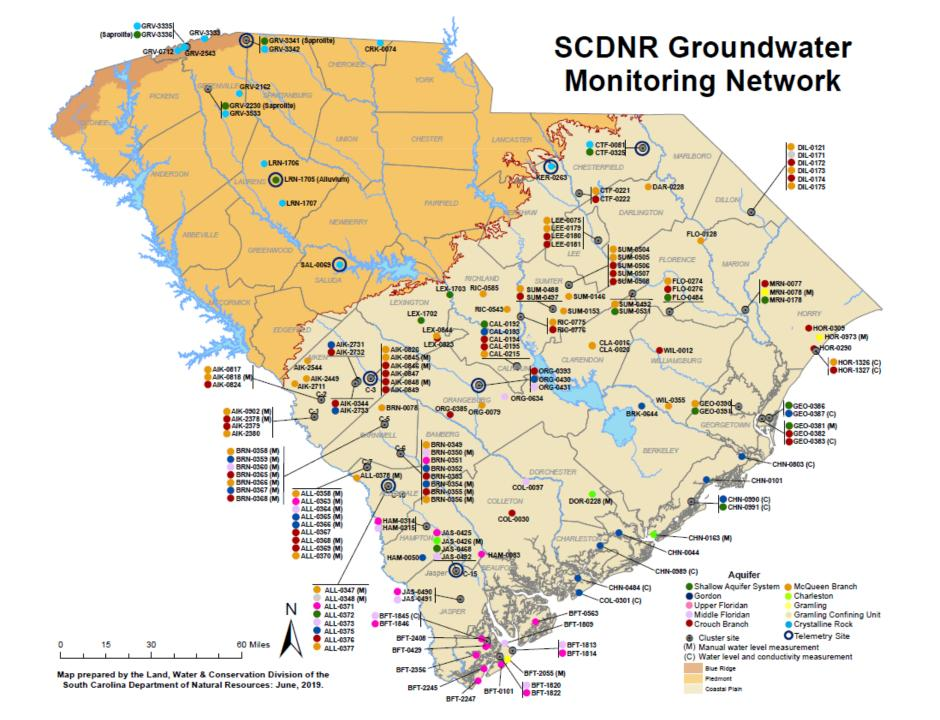


South Carolina Department of Health and Environmental Control

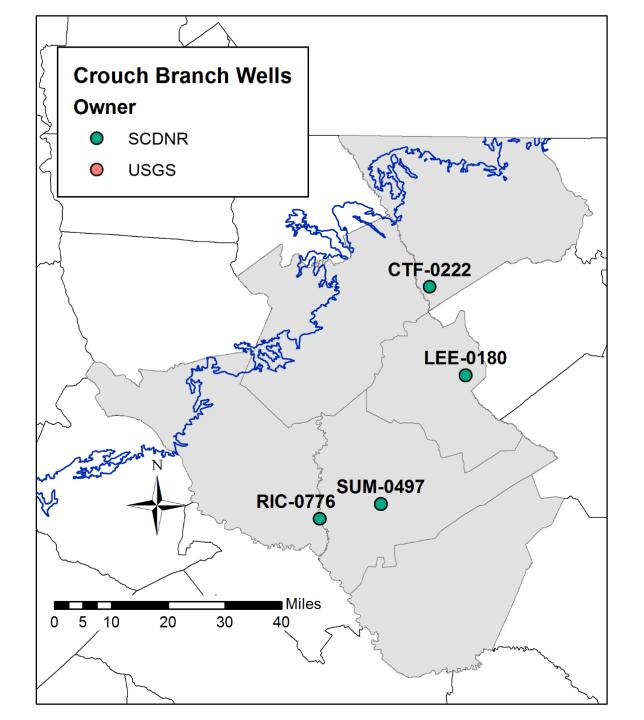
Current Groundwater Conditions

Water Level Measurements

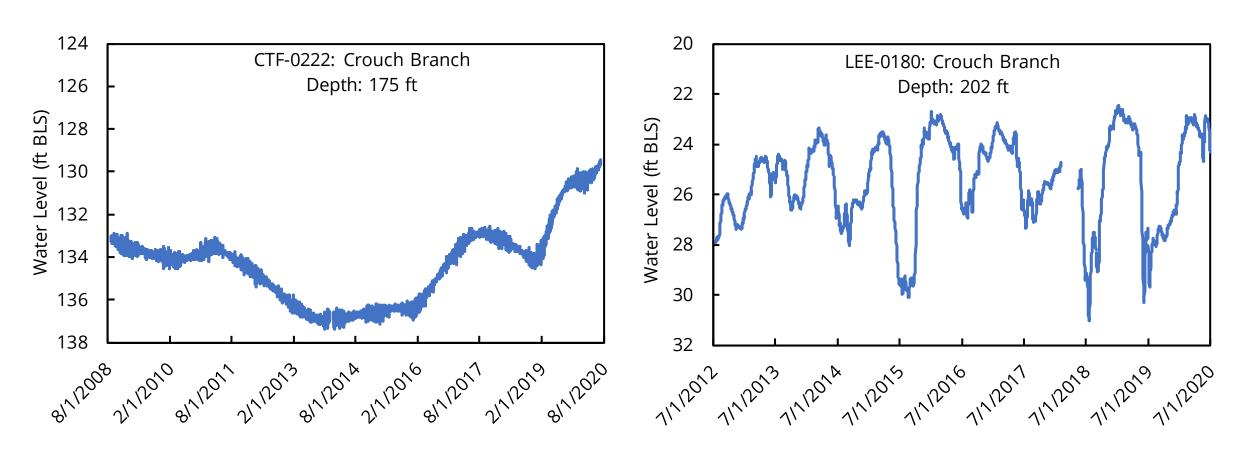
- Time-series measurements of the water level below land surface (BLS) at a specific place.
 - How has the water level at this location changed over time?
- 'Snapshot' of water level in wells screened in an aquifer.
 - What is the current condition of groundwater over a large area?
- Wells maintained by SCDNR and USGS.



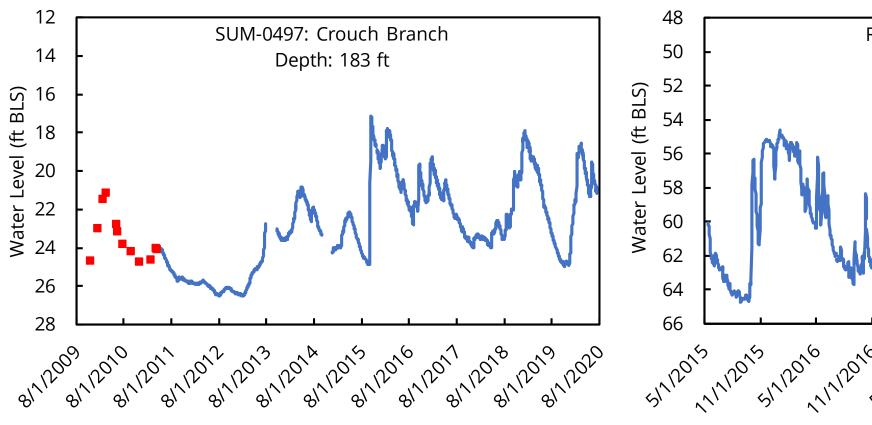
Crouch Branch Aquifer

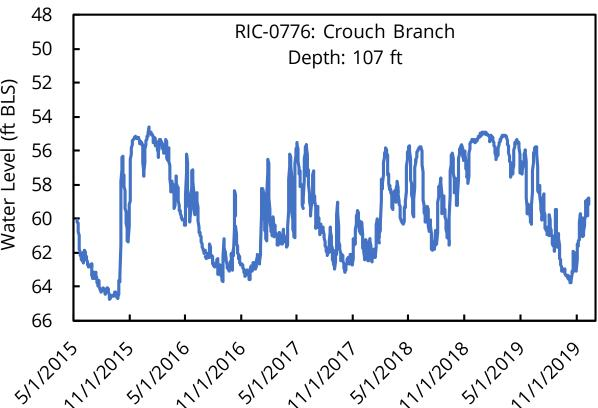


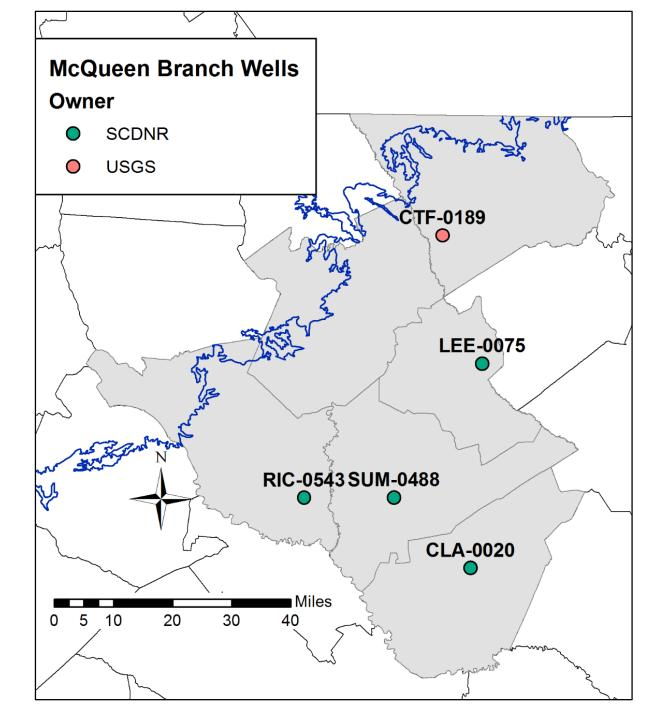
Crouch Branch Aquifer

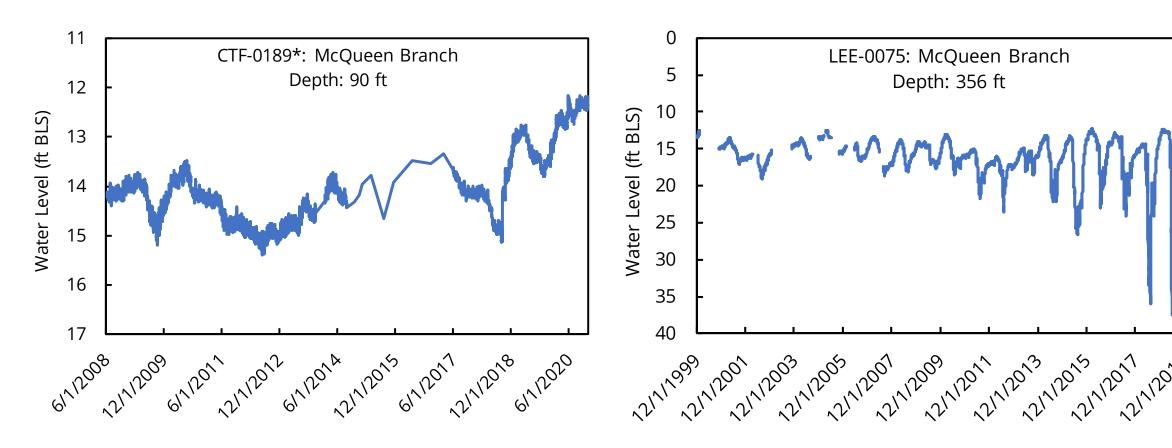


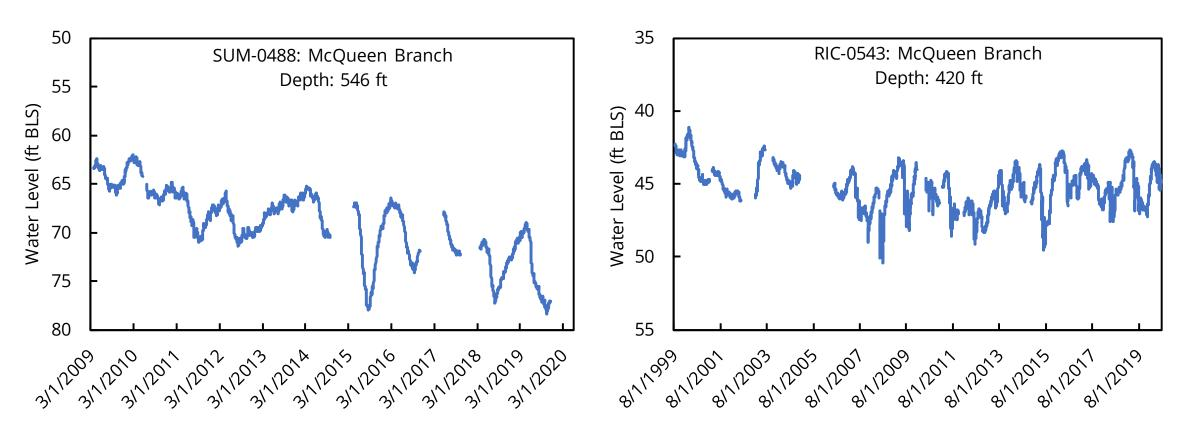
Crouch Branch Aquifer

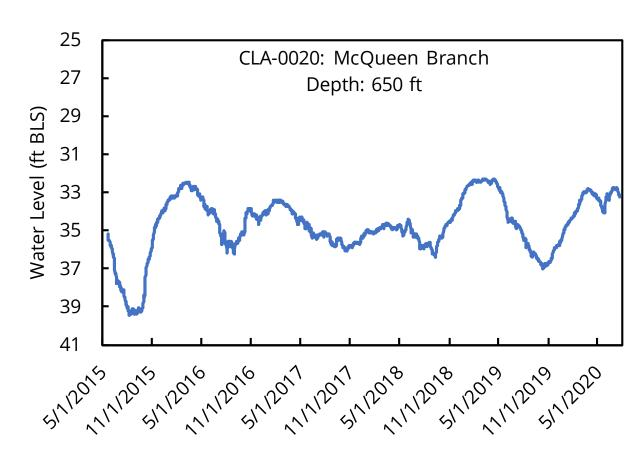








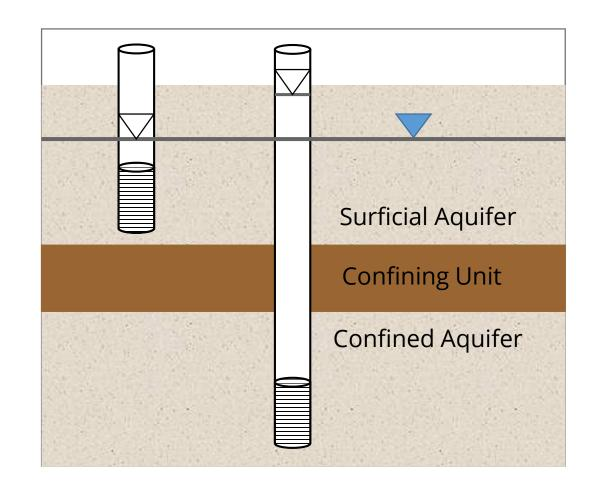




Impact of Groundwater Withdrawal

Measuring Water Levels and Potentiometric Surfaces

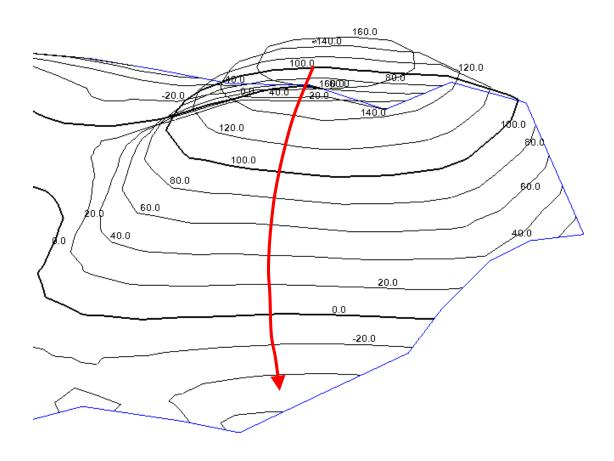
- ■Water Table (free surface of the groundwater)
- ☐ Potentiometric Surface (pressure surface of groundwater in the confined aquifer)
- ☐Water flows from high to low water levels (or hydraulic head)

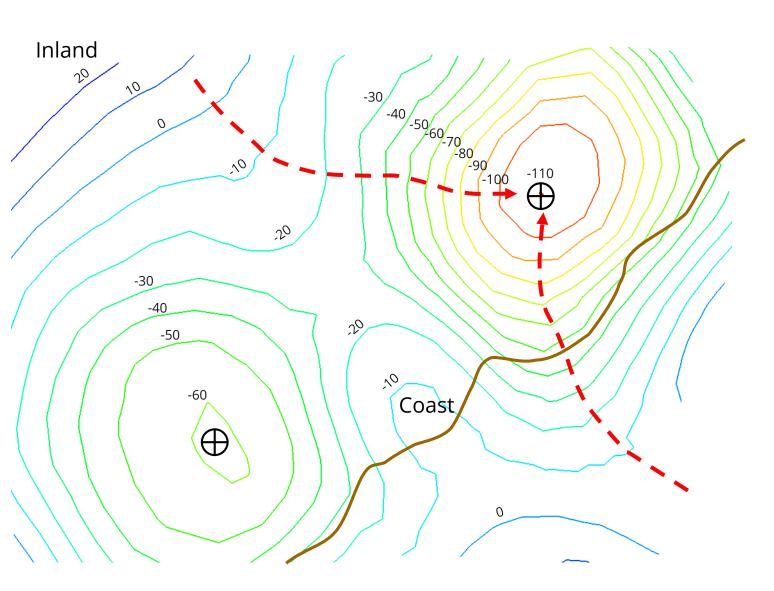


/40.0

Contour Lines and Groundwater Flow Directions

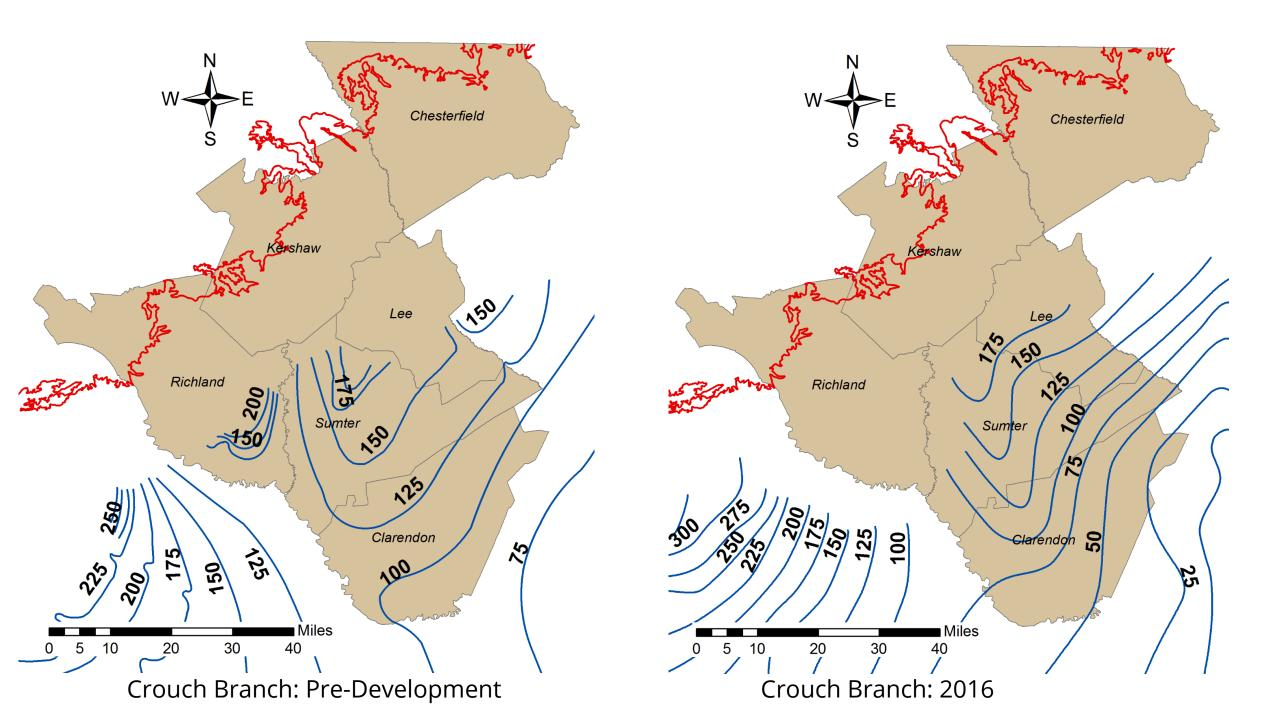
Closely spaced contour lines represent a steeper gradient. Groundwater flows "downhill" at 90° to the contour lines.





Pumping Cones (Cones of Depression)

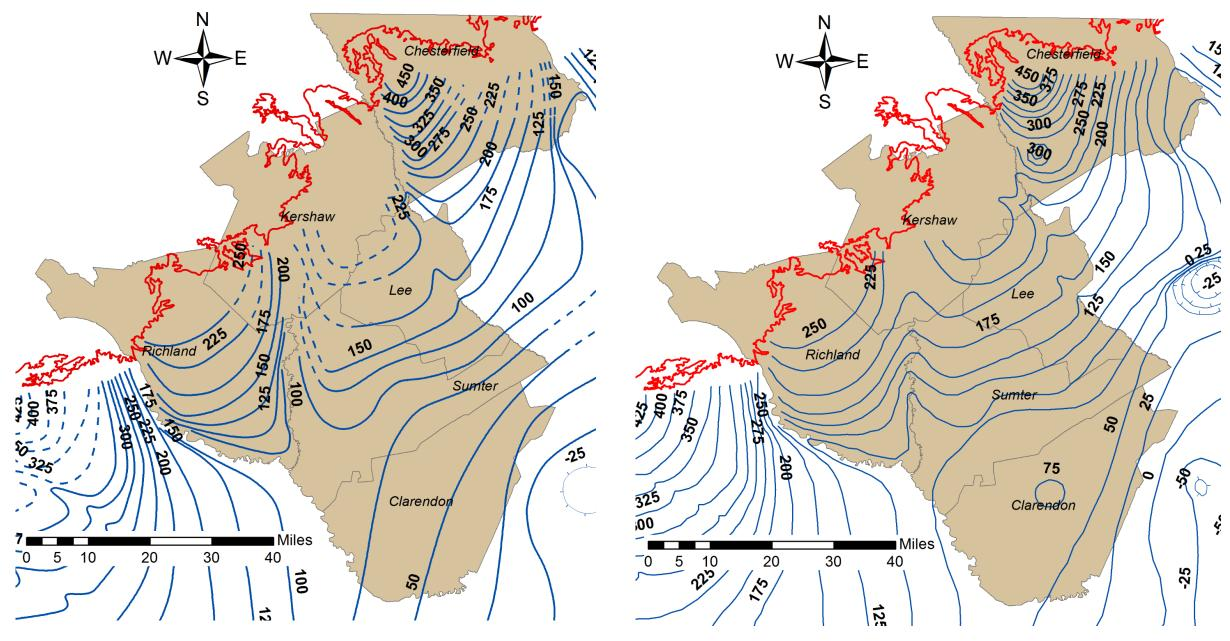
- Excessive groundwater withdrawal alters the water table or potentiometric surface resulting in:
 - > changes to inland flow paths.
 - > reverses in the normal off-shore direction of net groundwater flow.
- Reversal of groundwater flow at the coast can cause coastal water supply (and other) wells to become salty.



Chesterfield Lee Richland Clarendon Miles 20 30 40

Crouch Branch Change in Water Level: Pre-Development to 2016

Potentiometric surface has declined in Sumter and Clarendon Counties more than 60 feet.



McQueen Branch (Middendorf): Pre-Development

McQueen Branch: 2019

Chesterfield/ Richland Sumter 100 Clarendon Miles -125 30 40

McQueen Branch Change in Water Level: Pre-Development to 2019

Potentiometric surface has declined in south Richland, Sumter and Clarendon Counties more than 75 feet.



South Carolina Department of Health and Environmental Control

Summary and Next Steps

Groundwater Balance

Groundwater Deposits

Recharge Surface water inflow Water injection



Change in Groundwater Storage (Savings)

Lowering of water table System compaction



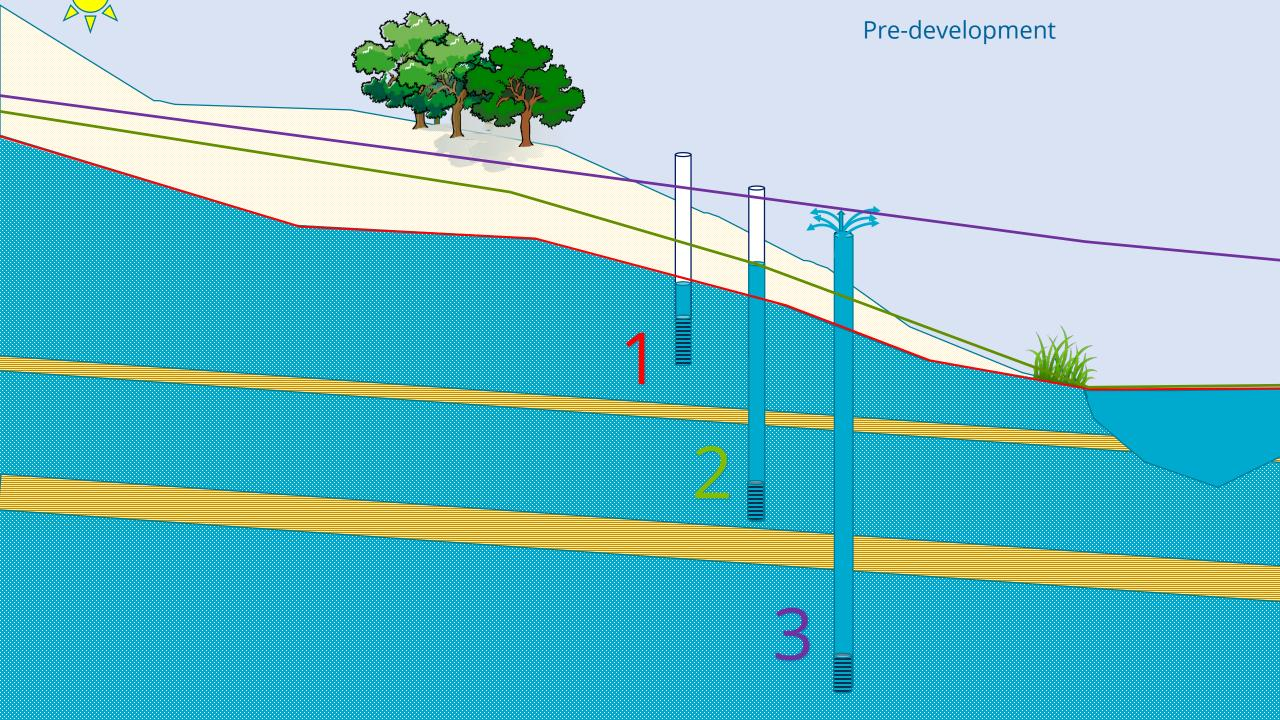
Natural Withdrawals

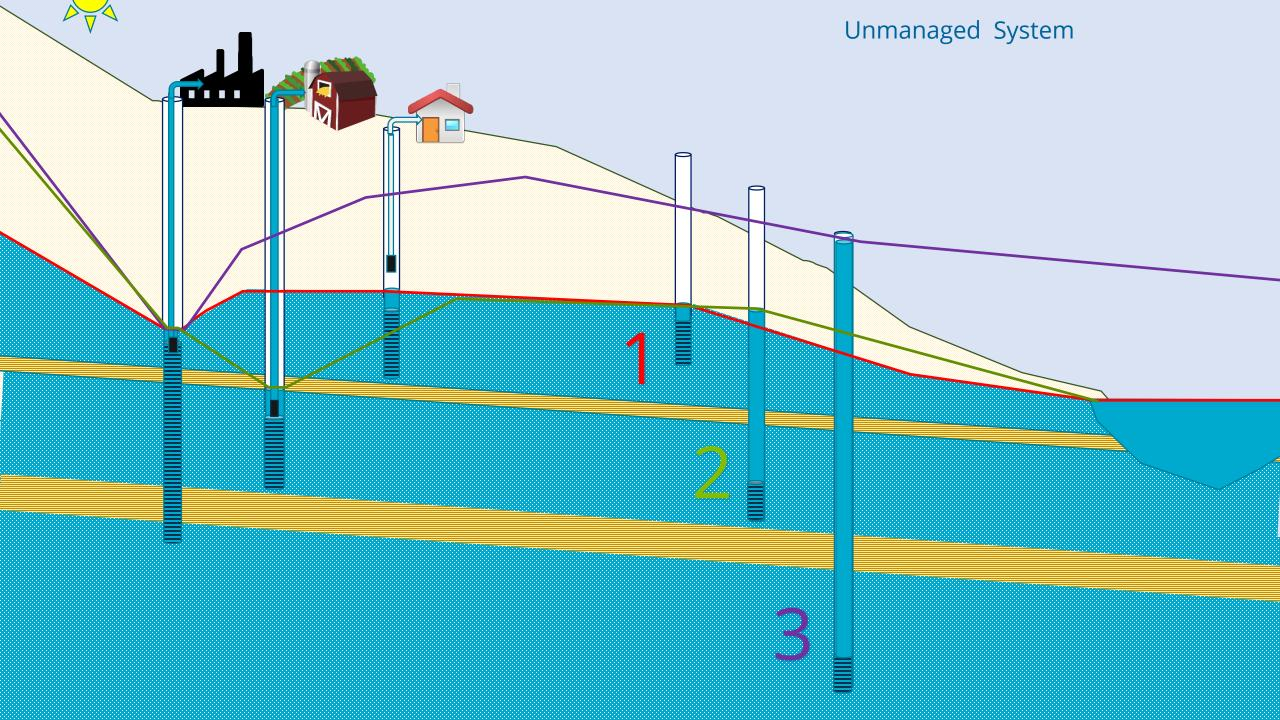
Surface water discharge Springs Evapotranspiration

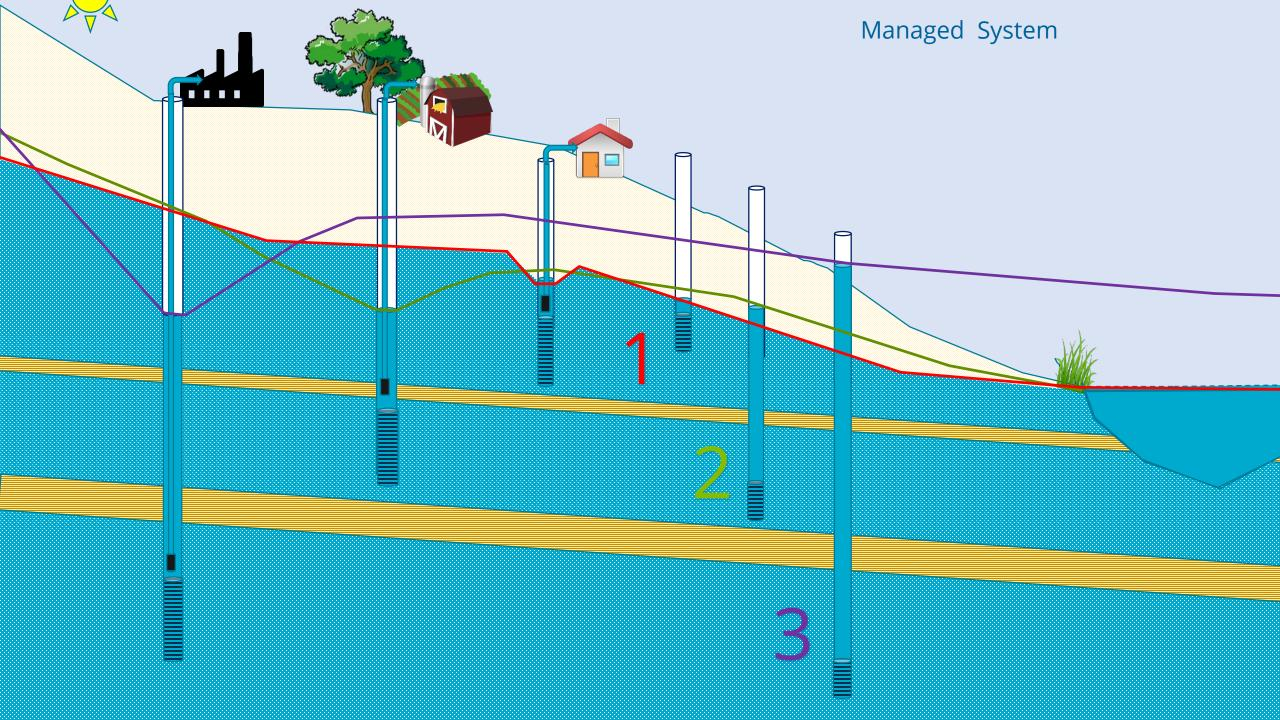


Well Withdrawals

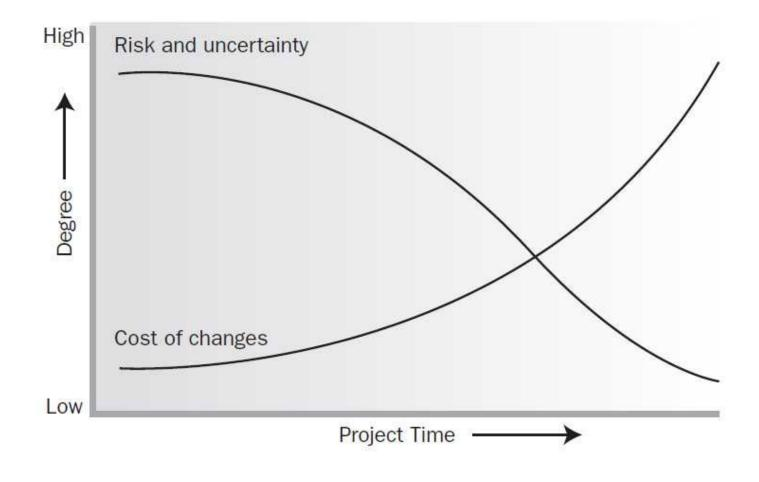
Water supply Industrial Irrigation







Project Lifecycle



Capacity Use Designation is Appropriate

- Number of high capacity wells has increased
- Increased demand on groundwater system has occurred and is expected to continue
- Potential for negative impacts to existing users and the natural system
- Management of the resource will get more difficult in the future



Next Steps

- Department will receive comments until February 13
- Notice of Public Hearing will be placed in State Register
- Public Hearing/ Presentation to the DHEC Board

dhec Healthy People Healthy Communities.

Proposed Capacity Use Area Timeline *

Summer Summer Fall Winter Spring Summer Fall 2021 Summer 2022 Summer 2022									
	DHEC Board Designation of Santee- Lynches Capacity Use Area	Outreach and Information Sharing	Stakeholder Planning and Workgroup Convened	Draft Plan Updates and Discussion	Draft Plan Finalized and Published	Proposed DHEC Board Review of Plan	Implement Program and Permitting Consistent with Plan		
	Public Hearing	Opportunity for Comments				Public Hearing			

Permitting Process

- An application and required documentation is submitted to the Department by a potential groundwater withdrawer
- 2. Department reviews application for completeness
- 3. Department performs a technical review of permit
- 4. All new and modified permits are Public Noticed
- 5. A Permit to Construct is issued if new wells are requested to be installed
 - Is not a Permit to Withdraw, only authorized construction of the well(s)
- 6. Permit to Withdraw is issued
 - If a new well was installed, the Department requires well records be submitted prior to issuance of a permit



CONTACT US

GWQuantity@dhec.sc.gov

Stay Connected











How to Participate



Click the Hand Raise icon to be called on to speak



Questions may be typed into the chat & will be addressed as time allows



Unmute with the microphone icon or by dialing *6 on your phone when called on to speak



Hand Raise (click this icon to indicate you would like to speak)



Chat (type to share a question)



Unmute (click the microphone icon to unmute when called upon)

